

Mooroolbark Station forecourt off Brice Avenue. The station design acknowledges past and present elements of the area while using soft and earthy tones to complement the characteristics of Mooroolbark. Artist's impressions only, subject to change.

YOUR NEW MOOROOLBARK STATION

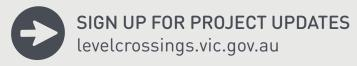
MANCHESTER ROAD, MOOROOLBARK MAY 2020

The level crossing at Manchester Road is being removed by building a rail bridge over the road. A new elevated station will be built as part of the project.

More than 24,000 vehicles use the crossing each day, where the boom gates can be down for up to a quarter of the morning peak.

A new multi-deck car park will be built at Mooroolbark Station. This will contribute to doubling car parking to 900 spaces, making it easier for commuters to find a park. Walking and cycling connections will be improved between the town centre, new station and through to the Red Earth Community Park.

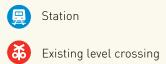
The project will be complete in 2022 and will lay the groundwork for further line upgrades, including the duplication of sections of the Lilydale line and a potential new station between Mooroolbark and Lilydale.



Authorised and published by the Victorian Government, 1 Treasury Place, Melbourne



YOUR NEW







Artist's impressions only, subject to change.



Mooroolbark Station forecourt and bus interchange

Mooroolbark Station entry looking south-east

Mooroolbark Station open space, west of Manchester Road

Mooroolbark Station 'kiss and ride' zone



Mooroolbark Station entry looking north-east *Artist's impressions only, subject to change.*

Your new Mooroolbark Station precinct



Urban design

The new station design and architectural approach acknowledges past and present elements of the area. A key palette of softer and earthier tones will complement the low-rise and leafier characteristics of Mooroolbark.



Landscaping

The planting and landscaping plan will use indigenous species to connect with the local character.



Materials

We are referencing the agricultural and rural connection to Mooroolbark with Coldstream stone and metal cladding on the new station.



Informal gathering space

A new community space will be created under the rail bridge, as a result of community input.



Improved connections

We are maximising active transport connections for the Mooroolbark precinct including improving the connection to the Red Earth Community Park.



Mooroolbark Station concourse

Artist's impressions only, subject to change.

How we are engaging

We regularly meet with traders, local residents and community groups and will continue to provide frequent community updates throughout the project.

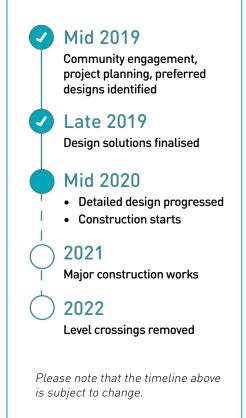
Community feedback has helped to determine how to use the new open space underneath the rail bridge at Mooroolbark.

If you have any questions, LXRP has a 24/7 hotline **1800 105 105** or email contact@levelcrossings.vic.gov.au, where feedback can be provided directly.



*These figures are based on community engagement conducted up until January 2020.

Project timeline





Translation service – For languages other than English, please call 9280 0780.

Please contact us if you would like this information in an accessible format.

If you need assistance because of a hearing or speech impairment, please visit relayservice.gov.au

CONTACT US

contact@levelcrossings.vic.gov.au 1800 105 105

Level Crossing Removal Project GPO Box 4509, Melbourne VIC 3001 Follow us on social media @levelcrossings

