



Community Liaison Group

West Group Meeting

23 April 2020





Roll Call





Introduction

Jim Williamson





Report from CLG community members





Actions from previous meetings





Construction Update





West Zone

Charles Fairbairn













M80 Interchange



Bridge deck pour



Top down bridge pre excavation



Deck barrier installation



Kororoit Creek Bridge



Kororoit Creek Bridge strengthening and widening works



Millers Road Interchange



Freeway widening works at Millers Road Interchange



Millers Road Interchange



New piers and abutment bearing replacement



Reinforced Soil Structure retaining wall under construction



New northern piers and bridge structures



New northern piers and bridge structures



Newport Rail Bridge to Williamstown Road




Newport Rail Bridge and Southern outbound Portal construction works




Williamstown Road and Northern inbound Portal construction works



Newport Rail Bridge







Acoustic panels surround the mobile scaffold which houses the hydro-blasting robot



Williamstown Road Interchange



Utility works inbound exit ramp



Pavement preparation works on the outbound entry ramp



Hyde Street Ramps





Site preparation to support construction of inbound Hyde Street off ramp and SUP

Artist impression of SUP on the northern ramp



Hyde Street Ramps





Bridge 30 piling - preparation works near Stony Creek for inbound Hyde St exit ramp



Pedestrian overpasses at Muir Street and Rosala Avenue



Artist impression of the pedestrian overpass - Rosala



Engaging in a COVID-19 world



Community Information Session - a traditional form of engagement



A Zoom meeting – now becoming the norm









Questions and discussion from CLG members on upcoming works





West Gate Tunnel Project MTIA Website Navigation

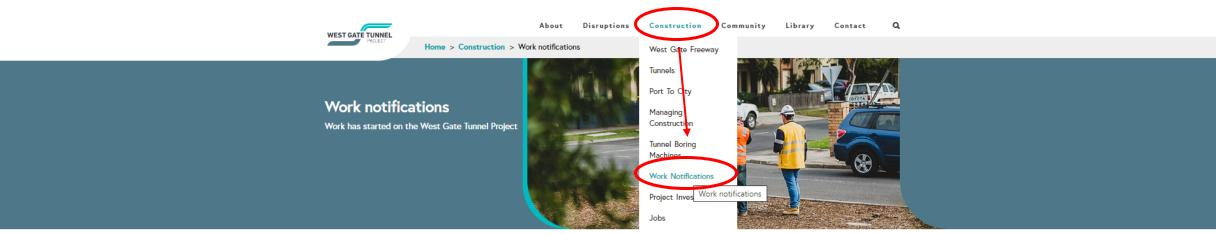
Lachlan McKenzie



Website links

- West Gate Tunnel Project
 - http://westgatetunnelproject.vic.gov.au/

- Victoria's Big Build disruption map
 - https://bigbuild.vic.gov.au/disruptions



We will often drop notifications of upcoming works into the letterbox businesses.

Cycling Detours

Soil Management

es and

Below you can find a list of recent notifications we have delivered to the:

- West Gate Freeway precinct (Altona North, Brooklyn, South Kingsville, Spotswood and Yarraville)
- <u>Tunnels precinct</u> (Footscray and Yarraville)
- Port to City precinct (Docklands, North Melbourne, Port of Melbourne and West Melbourne)

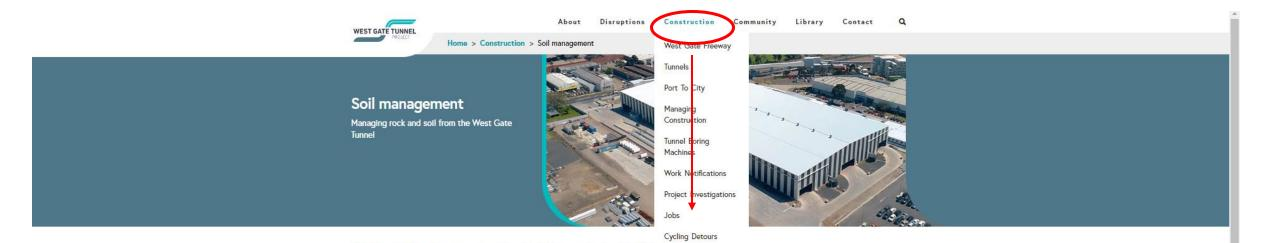


More information

We want to keep you informed and work together to make things easier during construction.

If you have any questions about the notifications above, do not hesitate to contact us on 1800 105 105.

For more information about construction activities, read more about managing construction or come along and meet the construction team




The project parties are working to find a long-term solution to safely manage the rock and soil created during tunnelling. This includes finding a permanent disposal site, and having a temporary, back-up holding site, to be used only when the permanent site can't be accessed.

Given the West Gate Tunnel Project is being built in former industrial areas, our extensive testing has found low levels of the group of chemicals known as PFAS will be found in some of the excavated soil during tunnelling.

To ensure it is managed safely for workers and the community, EPA Victoria and Worksafe Victoria requirements will be met at every step of the way.

Key information



To build the West Gate Tunnel, approximately 1.5 million cubic meters of rock and soil will no Digging up this amount of soil to build the West Gate Tunnels will be a 24/7 operation at or

Fact sheets: Proposed soil management facilities currently being investigated



Disruptions

Construction Community Library

Contact

Home > Community > Local community

Local community

Find out what's happening in your local area



Key information for people who live, work or play near the West Gate Tunnel Project.

Find out about what's happening in your local area, Community Liaison Groups, information secsions and other key topics for locals.

Local community - related information
















The West Gate Neighbourhood Fund has been established by the Victorian Government to support communities in Melbourne's inner west during the construction of the West Gate Tunnel Project.

The \$10 million government fund is managed by the West Gate Tunnel Project, Major Transport Infrastructure Authority, who are also responsible for managing the West Gate Tunnel Project on behalf of the Victorian Government.

Offered in two components – partnerships and grants, the West Gate Neighbourhood Fund will allow not-for-profit groups to access funding for projects that bring people together and build community capacity.

The program is designed to support these inner west communities, prioritising those who are most affected by the construction of the West Gate Tunnel Project, ensuring that the benefits of the project to the local community start now.

A range of activities will be eligible for funding through the program, including projects that:

- · celebrate heritage, history or diversity,
- · contribute to safe and liveable environments,
- · focus on arts and culture,
- · emphasise learning and development, or
- · enable greater participation and access of community members.

There will be one round of partnerships and one round of grants each financial year.


Partnerships applications are now closed

Hobsons Bay City Council and Maribyrnong City Council are assisting with this program under the direction of WGTP, MTIA by making available their grants application system, and for entering into further agreements with successful applicants.

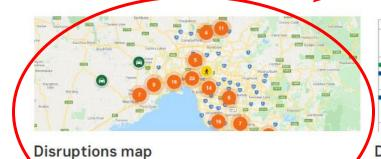
+



As we bring the pieces together, there'll be disruptions to the public transport and road networks.







e the planned disruptions on the road and public transport networks



Disruptions calendar

Subscribe to our calendars to stay up to date with the major planned



Actions arising and close

