

# HURSTBRIDGE LINE DUPLICATION PROJECT

APRIL 2023



*New Montmorency Station entrance includes ramps for easy access - view from Were St and Binns St. Artist impression only – subject to change* 

## Benefitting the community

The second stage of the Hurstbridge Line Duplication delivers further improvements for Melbourne's north east, including more train services, less crowding on peak trains and better connections to public transport.

As part of the project, we built new modern stations at Greensborough and Montmorency and upgraded Diamond Creek Station.

We also duplicated two kilometres of rail track between Greensborough and Montmorency stations and one and a half kilometres between Diamond Creek and Wattle Glen stations to allow more trains to run more often.

Additionally, we're also delivering stage one of your new shared walking and cycling path between Greensborough and Montmorency. From **Sunday 28 May 2023**, there will be a new timetable on the Hurstbridge Line.

There will be an additional:

- Two early weekday AM services from Hurstbridge
- One AM peak service from Hurstbridge
- Two AM counter peak services from Flinders Street
- One weekday PM service
  from Flinders Street
- One weekday peak PM service
  from Flinders Street
- One weekday PM counter peak service from Hurstbridge

Timetables and more information is available at **ptv.vic.gov.au**, PTV's journey planner app and **metrotrains.com.au** 



### SIGN UP FOR PROJECT UPDATES

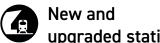
levelcrossings.vic.gov.au





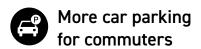
# **PROJECT BENEFITS**

Once complete, the Hurstbridge Line Duplication project will benefit not only public transport users by providing new and upgraded stations and more trains more often, but will also improve local amenities and facilities, walking and cycling connections and safety.



## upgraded stations

- 2km of track duplication between Greensborough and Montmorency
- 1.5km of track duplication between • Diamond Creek and Wattle Glen
- New Greensborough Station
- New Montmorency Station
- Upgraded Platform 2 at Diamond Creek Station
- Accessibility entrance points at Greensborough and Montmorency stations.



- Approximately 40 additional commuter parking spaces at Greensborough Station
- Approximately 30 additional commuter parking spaces at Montmorency Station.
- \*Total car parking spaces is following completion of both the Hurstbridge Line Duplication project and Car Parks for Commuters Program in late 2024



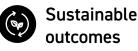
#### Walking and cycling upgrades

- A new **2km** shared walking and cycling path between Greensborough and Montmorency stations
- Existing pedestrian crossing at Greensborough and Montmorency stations rebuilt as active pedestrian crossings
- Existing pedestrian crossing at Diamond Creek Station upgraded as active pedestrian crossing
- A new active pedestrian crossing at Parkway Drain behind Diamond Valley College
- New secure bike storage facilities and bike hoops at Greensborough and Montmorency stations.



#### Improved safety

- Upgraded lighting at Greensborough, Montmorency and Diamond Creek stations
- New CCTV cameras at Greensborough and Montmorency stations
- Better weather protection at Greensborough, Montmorency and Diamond Creek stations.



- Rainwater tanks at stations to be used for toilets, washdown areas and landscaping at Greensborough and Montmorency stations
- Solar panels at Greensborough and Montmorency stations.



#### More landscaping and vegetation

- More than 83,000 trees, plants and shrubs once works are complete
- Planting will be a combination of native trees, shrubs, flowering plants and grasses that enhances the ecological character of the local area.

\*These plantation numbers may change as the project progresses.

New Greensborough Station - view from Poulter Ave. Artist impression only - subject to change







Facebook page

The best way to stay up to date on the project is to:



Sign up to email updates at levelcrossings.vic.gov.au/subscribe

Send us a private message on the Level Crossings Removal Project



Call us on 1800 105 105



Email contact@levelcrossings.vic.gov.au



## STAY UP TO DATE ON OUR WORKS

Scan the QR code or text Hurstbridge to 0429 839 892 to sign up for SMS updates about the Hurstbridge Line Duplication

Stairs and lifts at the new Greensborough Station - view from Poulter Ave (Hurstbridge bound). Artist impression only - subject to change



# **Project timeline**

#### 2019

- Site investigations
- Community consultation •

#### Early 2020

- Site investigations
- Planning consultation

#### Late 2020

- Community consultation
- Station precinct layouts announced
- Enabling works started

#### 2021

- Station designs released
- Construction begins

#### 2022

Construction continues

#### Early 2023

Shared walking and cycling path construction begins

#### Mid 2023

- Duplicated track complete
- New stations open
- Shared walking and cycling path construction begins

#### End 2023

- Shared walking and cycling path construction complete
- Landscaping and other project completion works finish

\*Timeline above subject to change.

Translation service - For languages other than English, please call 9209 0147.

Please contact us if you would like this information in an accessible format.

If you need assistance because of a hearing or speech impairment, please visit relayservice.gov.au

### **CONTACT US**

contact@levelcrossings.vic.gov.au 1800 105 105

Level Crossing Removal Project GPO Box 2392, Melbourne VIC 3001

Follow us on social media @levelcrossings

