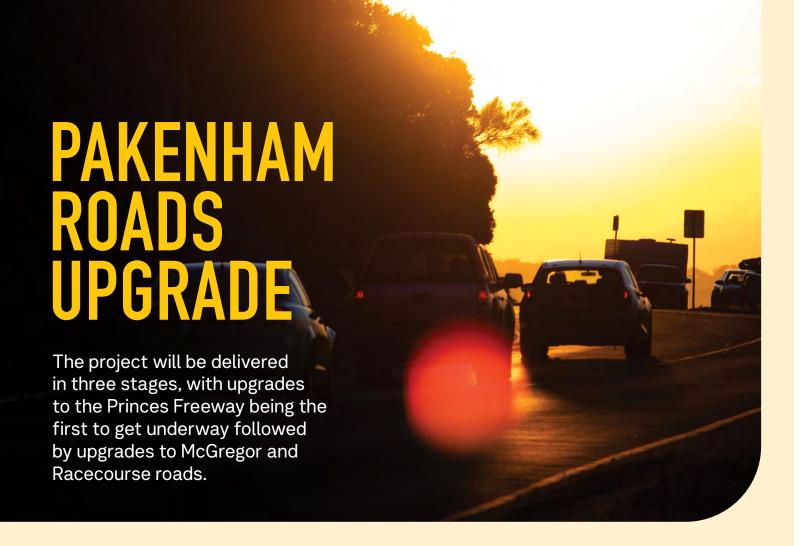




OCTOBER 2022

Community and Business Consultation Summary





PROJECT BENEFITS



Reducing bottlenecks and improving traffic flow



Safer outcomes for all road users



Better connections to and from the **Princes Freeway**



More walking and cycling options

Consultation

Between 22 August and 18 September 2022, we asked for feedback to help inform our planning and shape the development of design options for Stage 1 of the upgrade.

Community members and local businesses told us how they currently use the Princes Freeway and Healesville-Koo Wee Rup Road in Pakenham, what their views are on access, efficiency, safety, and what's important in the local area.

We thank everyone who took the time to provide feedback

ONLINE **SURVEYS COMPLETED**

REACHED VIA SOCIAL MEDIA ADVERTISING



OF SURVEY RESPONDENTS

VISITS TO THE ENGAGE VICTORIA WEB PAGE

140 COMMUNITY POP UP **ATTENDEES**

What we heard

These quotes highlight the common themes expressed by respondents.

There is an urgent

of the outbound off

build up on freeway

in afternoon peak."

Many people, including

Racecourse roads during

busier periods due to the

congestion and delays."

avoid McGregor and

myself, actively

I'M REALLY HAPPY TO HEAR THIS WORK IS BEING PLANNED AND I HOPE IT GOES AHEAD.'

need for the duplication ramp lane at McGregor Road. The single lane is causing dangerous traffic

The Bald Hill / Racecourse Road roundabout should be replaced with a set of traffic lights as it's dangerous and creates a rather large amount of traffic in peak periods."

Make the area feel like a natural part work being done in of the environment earth. More greenery being taken care

It would be great to improve the area visually with some indigenous features. Good maintenance and cleanliness is important. Planting of native flora would be ideal."

It's great to see there's Pakenham but would like to see the potholes of on our other roads."

OF COMMUNITY RESPONDENTS SUPPORT THE UPGRADE

Key themes

Community survey

- 88% of respondents live in the area and 21% work in the area
- English is the preferred language of survey respondents (96%)
- most respondents drive through the area everyday (83%), most often in the afternoon between 2pm and 5pm (74%). Cars are the primary form of transport (94%) followed by bicycles (1%) and public transport (1%)
- 93% of respondents had concerns when travelling through the project area. Dangerous driver behaviour (15%), lack of walking/ cycling/trail connections (14%), lack of public transport (13%), and congestion (12%) are the top concerns for respondents
- 66% of respondents agree that high impact, short term disruptions are preferable to low impact long term disruptions

- more than 50% of respondents suggested that native plants and vegetation be used in the project's landscaping
- when asked to rate the current walking and cycling paths and connections in the area, 44% of respondents found them to be poor while **38%** found them to be at least fair
- when asked about what more they'd like to see with path and trail connections in the area, respondents identified walking paths (38%) to be the main point of focus.

Business survey

- 89% support the upgrade
- 95% believe the upgrades would improve their business operations
- 68% would prefer high impact, short term disruptions.

Interactive map and O&A tool

- number of potholes in the area
- current and future levels of traffic and congestion in the area
- duplication of roads in the area including Racecourse, Bald Hill and McGregor roads
- level of noise during and post construction
- addition of new ramps and upgrade of existing ramps at the McGregor Road interchange
- levels of disruption during construction and how access and connectivity in the area will be affected.

As much connection as possible between both sides of the freeway. With the commercial and residential growth on the southern side of the freeway, there must be access for pedestrians and cyclists."

As the community grows, it will become more sensible to have multiple entry and exit points, reducing traffic congestion and wait times."

not a scar on the

and trees."

Pakenham Roads Upgrade Stages

- Stage 1 Princes Freeway interchanges upgrade
- Stage 2 McGregor Road Upgrade
- Stage 3 Racecourse Road Upgrade

What's next

Feedback is being used to inform the project's detailed designs as well as planning for how we build the upgrade.

Early works and investigations are currently being carried out. We'll reach out to the community again in 2023 for feedback regarding stages 2 and 3 of the upgrade.

More information

For more information visit roadprojects.vic.gov.au/ pakenham-roads.

You can contact Major Road Projects Victoria on 1800 105 105 or email contact@roadprojects.vic. gov.au if you have any questions or require more information.

Sign up for email and SMS updates by visiting roadprojects. vic.gov.au/subscribe, texting 'PKHM' to 0499 073 073 or by scanning the QR code below.



Planning timeline

 \bigcirc

Mar 2022

Funding committed to Pakenham Roads Upgrade

 \bigcirc

Apr 2022 to Jan 2023

Planning and procurement

Mid to late 2022


Site investigations and early works

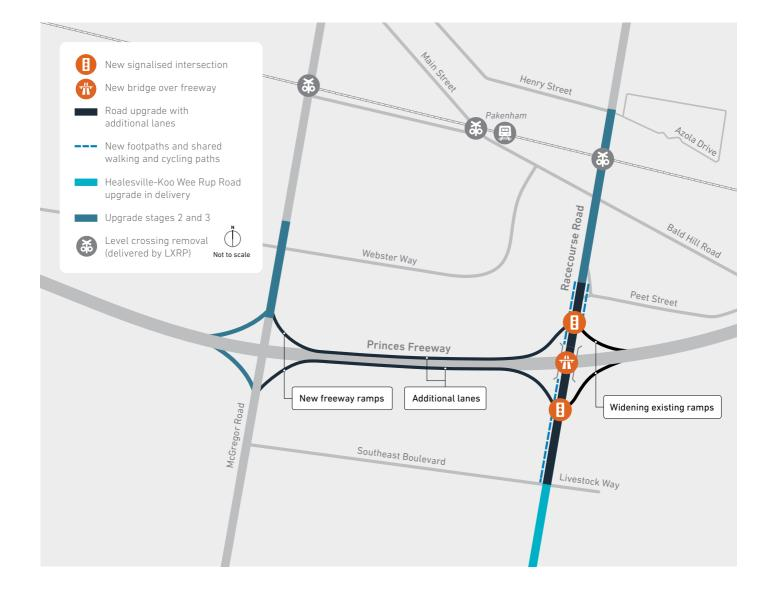
Early 2023

Contract awarded and works begin

Mid-2025

Project completion





roadprojects.vic.gov.au



For languages other than English please call 9209 0147

1800 105 105 (call anytime) contact@roadprojects.vic.gov.au











