

Burwood works update

March 2025

Works are underway in Burwood to deliver Suburban Rail Loop (SRL) East for Melbourne and Victoria.

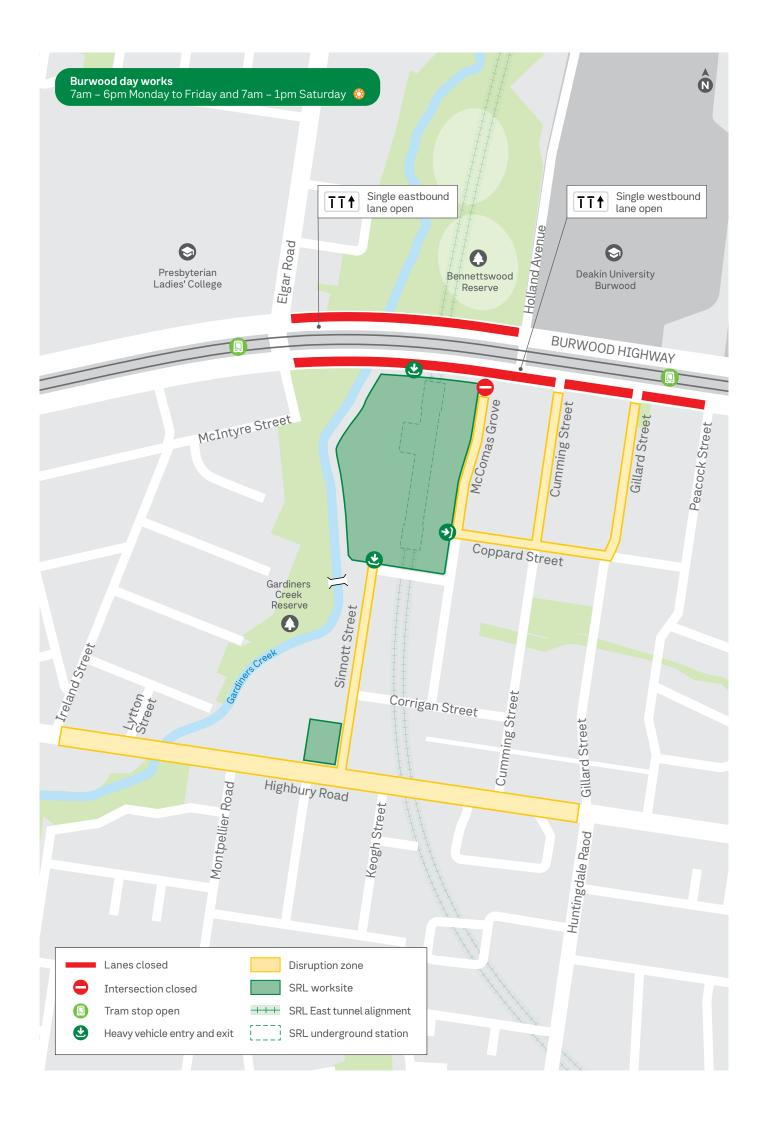
What we are doing

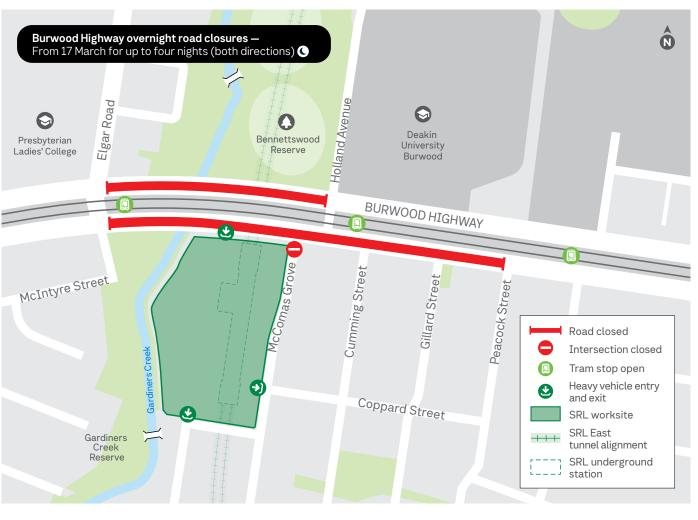
- 🝪 Day works 7am 6pm Monday to Friday and 7am 1pm Saturday
- Night works 6pm 7am Monday to Sunday
- **Extended works** 6am 10pm Monday to Saturday

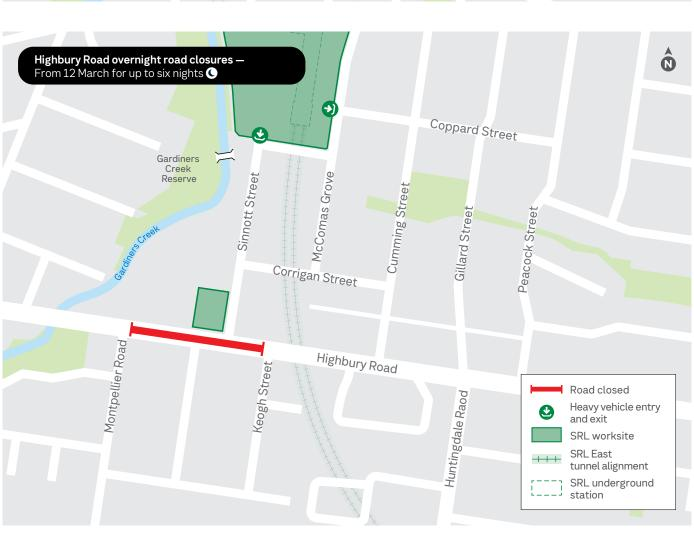
| Where | When | What we are doing | What to expect |
|---|---|---|--|
| SRL site compound | ⚠ Ongoing to mid-2025 | Building a tunnel access structure | Medium levels of noise and dustLight spillage |
| Burwood Highway, Burwood Westbound | Ongoing to mid-2025 From Monday 17 March for up to three weeks | Moving underground servicesRoadworks | Overnight road closure between McIntyre Street and Peacock Street from Monday 17 March for up to four nights Double lane closures between McIntyre Street and Peacock Street Pedestrian detours Changed traffic conditions will continue until mid-2025. We will continue to communicate these changes in advance |
| Burwood Highway, Burwood Eastbound | From Monday 17 March for up to three weeks From Monday 17 March for up to three weeks | Moving underground services | Overnight road closure between Elgar Road and Holland Avenue from Monday 17 March for up to four nights Double lane closures between Elgar Road and Holland Avenue from Monday 17 March for up to three weeks Pedestrian detours |
| Coppard Street, Cumming Street, Burwood | Ongoing to mid-2025 | Transporting site materials | Frequent truck movements during daytime hours Up to 53 car spaces closed Medium levels of noise, dust and vibration |
| Sinnott Street, Burwood | ₿ Ongoing to late-2025 | Moving underground services Transporting site materials | Road closures in stages from Wednesday 12 March for up to two months Traffic management in place between Corrigan Road and Highbury Road Frequent truck movements during daytime hours Up to 40 car spaces closed Pedestrian detours |
| Network Support Facility Site | ⚠ Ongoing to late-2025 | Building structures for the Network Support Facility | — Medium levels of noise, dust and vibration |
| Highbury Road, Burwood | Ongoing to mid-2025 From Wednesday 12 March for up to six nights | Moving underground servicesTransporting site materials | Overnight road closures between Montpellier Road and Keogh Street from Wednesday 12 March for up to six nights Lane closures between Ireland Street and Gillard Street Medium levels of noise, dust and vibration Pedestrian detours |













Burwood Community Event - Sunday 16 March 10am-2pm

 $Lundgren\,Chain\,Reserve\,Playground,\,37\,Cumming\,Street,\,Burwood$

Join us for a free community event where you can enjoy coffee, doughnuts, face painting, and more!

Impacts

As with all major infrastructure projects, surrounding communities may experience some impacts during construction. The Project supports businesses and residents to continue to live, work, study and shop in their community.

Please contact us on 1800 105 105 to discuss support available if you are impacted by our works.

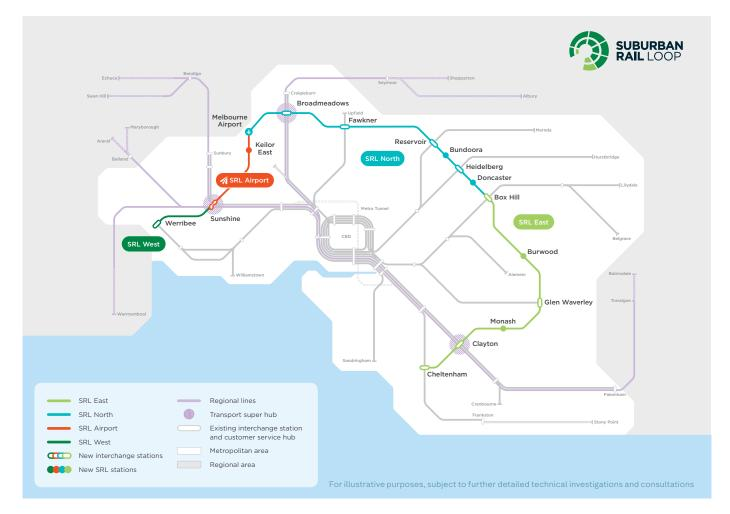
How we will manage our works

We will minimise impacts to the community by:

- Maintaining access to businesses and homes
- Transporting materials from site in covered trucks to minimise dust
- Installing road safety and detour signage

- Positioning light towers away from properties
- Monitoring noise, dust and vibration levels
- Turning off equipment when not in use
- Using water and dust suppressants.

Thank you for your patience and cooperation as we progress the delivery of SRL East at Burwood.



To receive SRL East works reminders via SMS text BURWOOD to 0429 469 592

contact@srla.vic.gov.au | 1800 105 105 (call anytime) suburbanrailloop.vic.gov.au

VICTORIA'S
BIG BUILD



Please contact us if you would like this information in an accessible format. If you need assistance due to a hearing or speech impairment, please visit **relayservice.gov.au**

