


Station Street, Beaconsfield Level Crossing Removal

Online Project Update Date: August 2024 Meeting number: 02











Acknowledgement of Country

In the spirit of reconciliation, we acknowledge the Traditional Custodians of Country throughout Victoria and their connections to land, waters and community.

We deliver our LXRP projects on Bunurong. Wurundjeri Woi-wurrung and Wadawurrung Country and pay our respects to their spirit and passion in their past and present custodianship of this Country.

We also pay our respects to the Elders of the Kulin Nation, past and present and extend that respect to other Aboriginal and Torres Strait Islander peoples.

LXRP is committed to be led by Victorian Aboriginal people to deliver great change on country and progress their social advancement.

Agenda

Item

Acknowledgement of Traditional Owners

Meeting etiquette

Welcome from Michael Galea

How we're building a road bridge video

Construction update

20 Beaconsfield Avenue update

Community engagement

Questions

Meeting close

Meeting etiquette



Please keep your microphones muted unless speaking



Please have your video turned on.



Questions will be answered at the end of the session.



You can type your question in the chat or use the raise hand feature on Zoom.

- We will capture any questions in chat during the session.
- This session will **NOT** be recorded.
- We will upload a copy of the presentation on our website and share it with you after the session.

Welcome

Michael Galea Member for South-Eastern Metropolitan Region

Level crossing free Pakenham Line

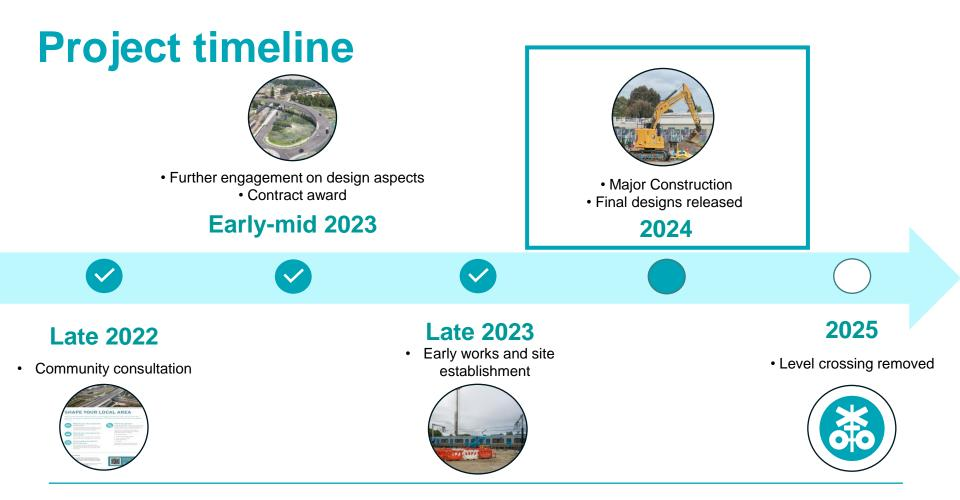
- The Pakenham Line is one of Victoria's **longest and busiest rail lines**, with Metro Trains Melbourne, V/Line trains and freight trains all using the line.
- Boom gates can be down for more than **40 minutes** in the morning peak, with **25 train services** timetabled on the line.
- Approximately **33,000** vehicles travel through Pakenham Line crossings each day.
- Works are part of the Victorian Government's commitment to make the Pakenham Line level crossing free by 2025.
- When the Metro Tunnel opens in 2025, an **additional 121,000 commuters** will be able to travel along the Cranbourne and Pakenham lines each week.
- With 45% more peak capacity, more trains will run more often.
- Removing the level crossing at Station Street, Beaconsfield will improve traffic flow and safety in one of Melbourne's **fastest** growing areas.





Construction Update

David Manibod Senior Project Engineer



Beaconsfield bridge coming to life



Bridge taking shape



We have installed 16 of the 52 bridge beams in May

- Each bridge beam weighs between 50-65 tonne



- The RSS (retaining) walls installed consist of
 - 144 panels
 - 10,500 tonnes of soil



We have built sections of the bridge deck including barrier installation and architectural bridge panels





Piling south of the rail line







Upcoming Works

Bridge works are underway south of the rail corridor including:



Ground improvement works



CMC piling works



Installing bridge structures



Northern carpark works



Beaconsfield Avenue roundabout works

- Works to construct the new roundabout on Beaconsfield Avenue will commence in late September.
 - · Beaconsfield Avenue will be closed.
 - Works will coincide with the **school holidays** to minimise impacts to local traffic.
 - Impacted residents will be notified by the project team prior to the works.



Detours will be in place.



Some out of hours works may be required.



20 Beaconsfield Avenue

Ryan Gray Project Manager

Station Street, Beaconsfield Level Crossing Removal Project - August 2024

20 Beaconsfield Avenue

The Project has worked to protect and retain as much of the property as possible resulting in:

Minor modifications only to the house

The key historical elements of the house will be retained

The garage will be retained and remain unchanged

The shed will be removed to commence works in the northern carpark

The Bunya Bunya Pine tree is being retained and appropriate environmental controls remain in place to protect the tree



The future use of the property will be determined by the Project following modification works.



House modifications

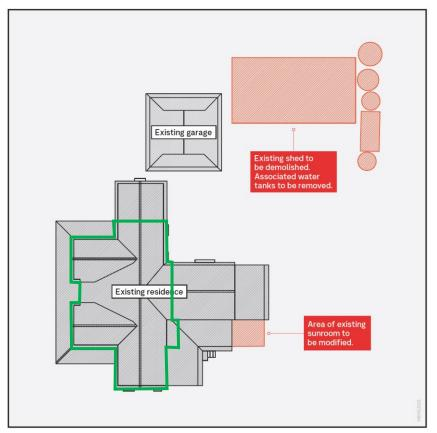
Only minor modifications are required to the property at the rear of the house, including the sunroom.



The modifications are required between the rear of the house and the bridge retaining wall to meet permit and bridge maintenance regulations.



The front shed will be removed to build the northern car park.



Community Engagement

Katherine Mulheron Senior Stakeholder Relations and Communications Advisor

Community events

Earlier this year, we held a community information and building blocks session at the Beaconsfield Neighbourhood Centre.

Planning is underway for the second half of the year where:





we will invite our local community to Beaconsfield Station, as we showcase local kinder and school artwork



conduct our next Online Project update



Working with the community



We develop a wide range of materials to keep the community up-to-date

_	_
	-
	_
	_
	_

Support local residents, schools and community groups to minimise impacts as much as possible



Door knocks and letter box drops to notify local residents of upcoming works



What else would you like to see?





Get in touch to chat to a member of the project team.

Keeping you up to date




Station Street, Beaconsfield / August 2024 Level crossing removal community update



Beaconsfield's new road bridge taking shape



Community Update



Works Notification

iñ.





Construction Update

Keeping in contact



EMAIL UPDATES

levelcrossings.vic.gov.au/subscribe

SMS UPDATES

Text **STATION** to **0418 998 433**

CONTACT CENTRE

Call: **1800 105 105** or Email: **contact@levelcrossings.vic.gov.au**



Share your feedback

Scan the QR code to share your feedback on the session.



Thank you

ACTIVELES AFP

X MEDIUM X LENGTH & DOMTA X ABINZS

DONE

1702 ×

AS/NZS