

Issue #01, November 2024

A new station in Tarneit's west

First look at early designs

The Victorian Government is building a new station in Tarneit's west to better connect the growing suburbs of the west to Melbourne's CBD.

To be delivered by the Level Crossing Removal Project, the new station will be located near the corner of Leakes and Davis roads. It will provide a much-needed public transport link on the Geelong Line as part of the V/Line network.

When it opens in 2026, the new station will include a four-bay bus interchange, parking for up to 400 commuters, and an accessible pedestrian underpass.

The station will also feature a welcoming and landscaped precinct, equipped with seating, separated walking and cycling pathways, bike hoops and secure bike storage.

Early designs for the station are now available to view. We're inviting the Tarneit community to get involved in the project by heading to our online engagement hub.

Visit our online engagement hub

Visit our online engagement hub, Engage Victoria, to:

- View the early designs
- Fill out a survey
- Share your feedback on the new station name
- Make a planning approval submission
- Ask the team a question
- Register for an information session



Scan the QR code or head to engage.vic. gov.au/new-station-in-tarneit-west

Delivered by the Level Crossing Removal Project



Your new station precinct

The new station, to be located 2.7kms west of Tarneit Station, will improve public transport services for the growing population of Tarneit.

The precinct will feature a pedestrian underpass, bus bays and shelters, walking and cycling paths, bike storage and landscaping.

Design for now and the future

We are planning for the future of rail services through Tarneit. With the proposed V/Line track duplication and electrification in future years, the design of the new station will support additional tracks that may be required, as well as any adjustments to the platforms. Furthermore, the area north of the station has been space proofed for additional parking spaces, a second bus interchange, and a vehicle access connection point into the station precinct to be added in the future.

Our design also ensures alignment with the proposed town centre and surrounding development, ensuring there will be cross corridor connections with the future precinct.

Station car park

Vehicle entry

Zebra crossing

Accessible parking

Pick up drop off zone

Future pedestrian and

cycling connections

Share your feedback on the station name

The new station in Tarneit's west needs a name! We are calling on the community to help us choose one.

View the shortlisted names for the station and share your feedback.

Be part of this local legacy-making opportunity by visiting

engage.vic.gov.au/new-station-in-tarneit-west


*The official name of the new station in Tarneit's west will be subject to the required Victorian Government approvals.



The new station in Tarneit's west

Legend

Station platform







Bus bays and shelters

Bus interchange

2.000. 0.10...80

(locked bike storage)

Bike hoops

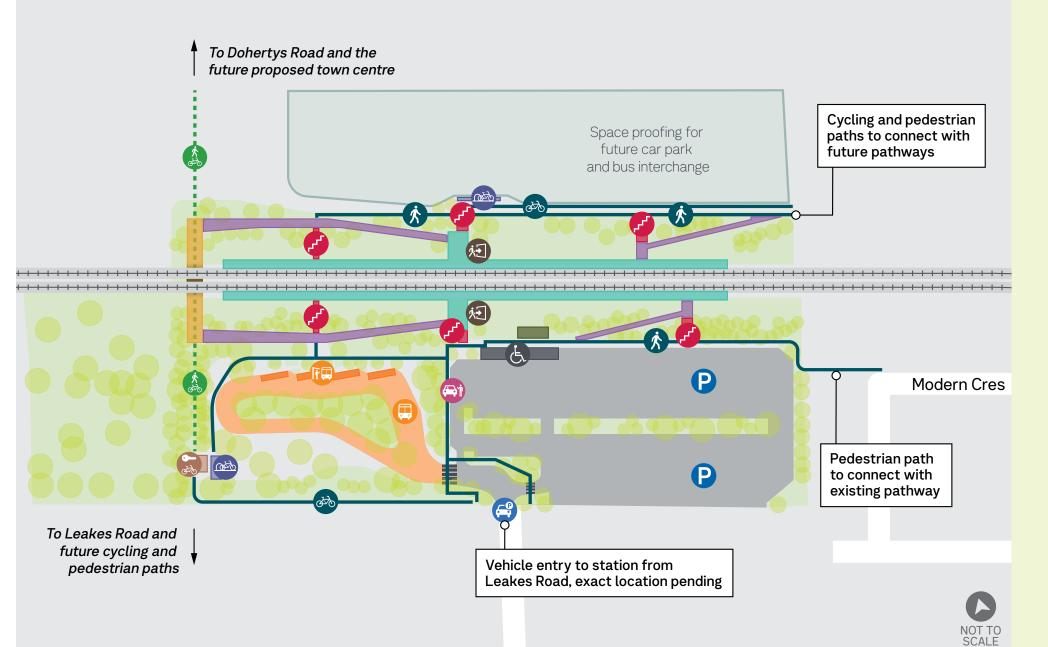
Landscaping

Protective Services
Officer facility

Cycling pati

Pedestrian paths

Main station entrance





Project benefits

The design and features of the new station in Tarneit's west will provide a range of benefits:



More access to public transport **services for the growing population** of Tarneit and Melbourne's outer west



Centralised bus services for the local community, with a new bus interchange located at the station



A better spread of station usage across the area, relieving commuter parking pressure at Tarneit Station



The precinct design will **align with nearby stations** on the V/Line network



Local residents will experience an **accessible**, **modern and welcoming** station precinct



Celebration of local flora and fauna through a **landscaped** entry space



Separated walking and cycling pathways through the precinct, connecting to existing and future local pathways



Well-lit, accessible pedestrian underpass underneath the rail line



Supports sustainable travel with cycling infrastructure



Safe movements of all precinct users through the use of pedestrian zones in the car park



Reduced disruptions and impacts due to offsite construction



Space proofing for additional tracks, transport services and a vehicle access connection on the north of the station

Planning approvals

Planning approval for this project will proceed under Clause 52.03 – Level Crossing Removal Project of the Wyndham Planning Scheme.

The Level Crossing Removal Project is seeking community feedback on a range of planning matters, including:

- the proposed project boundary
- construction-related environmental, heritage and amenity impacts
- native vegetation
- management of potential impacts
- other project matters.

Feedback will inform the Minister for Planning's assessment of the project under Clause 52.03.

Scan the QR code below to complete a planning submission. You can also contact us by calling 1800 105 105 or emailing contact@levelcrossings.vic.gov.au to request a hard copy planning approval form. All submissions



must be received by 11.59pm Sunday 15 December 2024.

ટાર્નેઇટના પશ્ચિમમાં તમારું નવું ટ્રેન સ્ટેશન

લીક્સ અને ડેવિસ રસ્તાઓનાં કાટખૂણાની નજીક, ટાર્નેઇટના પશ્ચિમમાં અમે જે નવું સ્ટેશન બનાવી રહ્યા છીએ તે વિશેના અમારા સર્વેક્ષણમાં ભાગ લેવા માટે અમે સ્થાનિક સમુદાયને આમંત્રિત કરી રહ્યા છીએ.



૨૦૨૬માં જ્યારે તે ખૂલશે, ત્યારે તે નવા વી/લાઇન સ્ટેશનમાં ચાર-સ્ટેન્ડવાળું બસ ઇન્ટરચેન્જ, ૪૦૦ જેટલા મુસાફરો માટે પાર્કિંગ અને રાહદારીઓ માટે પસાર થવાના સુલભ માર્ગનો સમાવેશ થશે.

અમારા ઓનલાઇન એન્ગેજમેન્ટ હબ પર સર્વેક્ષણો ભરો, પ્રશ્ન પૂછો અથવા આગામી સમુદાય માહિતી સત્રો વિશે જાણો.

હબની મુલાકાત લેવા માટે QR કોડ સ્કેન કરો અથવા engage.vic.gov.au/new-station-in-tarneit-west પર જાઓ.

Tarneit's West में आपका नया ट्रेन स्टेशन

हम स्थानीय समुदाय को उस नए स्टेशन के बारे में अपना सर्वेक्षण भरने के लिए आमंत्रित कर रहे हैं जो हम Tarneit's West में Leakes और Davis सड़कों के कोने के पास बना रहे हैं।

जब यह 2026 में खुलेगा, तो नए वी/ लाइन (V/Line) स्टेशन में चार-बे बस इंटरचेंज, 400 तक यात्रियों के लिए पार्किंग और एक सुलभ पैदल यात्री अंडरपास शामिल होगा।

सर्वेक्षणों को भरें, प्रश्न पूछें या हमारे ऑनलाइन इंगेज़मेंट हब में आगामी सामुदायिक सूचना सत्रों के बारे में जानें।



क्यूआर कोड को स्कैन करें या हब पर जाने के लिए engage.vic. gov.au/newstation-intarneit-west पर जाएं।

ਟਾਰਨੈਟ ਦੇ ਪੱਛਮ ਵਿੱਚ ਤਹਾਡਾ ਨਵਾਂ ਰੇਲਵੇ ਸਟੇਸ਼ਨ

ਅਸੀਂ ਟਾਰਨੈਟ ਦੇ ਪੱਛਮ ਵਿੱਚ, ਲੀਕਸ ਅਤੇ ਡੇਵਿਸ ਰੋਡ ਦੇ ਚੌਰਾਹੇ ਦੇ ਨੇੜੇ, ਬਣ ਰਹੇ ਨਵੇਂ ਸਟੇਸ਼ਨ ਬਾਰੇ ਸਾਡੇ ਸਰਵੇ ਨੂੰ ਭਰਨ ਲਈ ਸਥਾਨਕ ਭਾਈਚਾਰੇ ਨੂੰ ਸੱਦਾ ਦੇ ਰਹੇ ਹਾਂ।

ਜਦੋਂ ਇਹ 2026 ਵਿੱਚ ਖੁੱਲ੍ਹੇਗਾ, ਤਾਂ ਇਸ ਨਵੇਂ V/ਲਾਈਨ ਸਟੇਸ਼ਨ ਵਿੱਚ ਚਾਰ-ਕਤਾਰਾਂ ਵਾਲਾ ਬੱਸ ਇੰਟਰਚੇਂਜ, 400 ਤੱਕ ਯਾਤਰੀਆਂ ਲਈ ਪਾਰਕਿੰਗ, ਅਤੇ ਅਪਾਹਜ ਲੋਕਾਂ ਲਈ ਪਹੁੰਚਯੋਗ ਪੈਦਲ ਅੰਡਰਪਾਸ ਸ਼ਾਮਲ ਹੋਵੇਗਾ।

ਸਾਡੇ ਔਨਲਾਈਨ ਏਂਗੇਜਮੈਂਟ ਹੱਬ 'ਤੇ ਜਾ ਕੇ ਸਰਵੇਖਣ ਭਰੋ, ਕੋਈ ਸਵਾਲ ਪੁੱਛੋ ਜਾਂ ਆਉਣ ਵਾਲੇ ਕਮਿਊਨਿਟੀ ਜਾਣਕਾਰੀ ਸੈਸ਼ਨਾਂ ਬਾਰੇ ਜਾਣਕਾਰੀ ਪ੍ਰਾਪਤ ਕਰੋ।



ਇਸ QR ਕੋਡ ਨੂੰ ਸਕੈਨ ਕਰੋ ਜਾਂ ਹੱਬ 'ਤੇ ਜਾਣ ਲਈ engage.vic. gov.au/newstation-intarneit-west 'ਤੇ ਜਾਓ।

塔内特西区 (Tarneit's West) 的新火车站

我们邀请当地社区填写有关我们在塔内特西区(靠近 Leakes路和 Davis 路拐角处)新建车站的调查问卷。

新的 V/Line 车站将于 2026 年 开放,届时将设有四个车位的 公交换乘站,最多可供 400 名 通勤者停车的停车场,以及一 条无障碍行人地下通道。

请访问我们的在线参与中心, 填写调查问卷,提出问题, 或了解即将举行的社区信息 咨询会。



请扫描二维码 或前往 engage. vic.gov.au/ new-stationin-tarneitwest 访问在 线参与中心。



Learn about the project and fill out our survey

View the early designs, fill out our survey, and ask us questions at our online engagement hub.

All questions and surveys must be received by 11.59pm Sunday 15 December 2024.

If you would prefer to fill out a hard copy feedback survey, please contact us on 1800 105 105 and we will mail a form to you.



Attend a community information session

We'll be hosting in-person and online information sessions in the coming weeks. Registrations are essential.

You can find out about the session dates and times and register at our online engagement hub at

engage.vic.gov.au/new-station-in-tarneit-west

Next steps

We still need to complete further technical assessments and site investigations. We will update the community as we carry out these works.

After further technical design and development, and site investigations, the final designs will be available to view in early 2025. Construction will begin in 2025 with the new station opening in 2026.

Project timeline



2023

Early development and planning work


Site investigations



Late 2024

Early designs released

Community engagement



Final designs released

Further community engagement



Major construction



Station opens

Major construction complete

Timeline subject to change.



Stay up to date

Be the first to know about the new station updates by signing up for regular email updates.

Sign up for SMS updates by texting **TARNEIT WEST to 0427 840 967.**

If you'd like to talk to us about the project, call **1800 105 105** or send an email to contact@levelcrossings.vic.gov.au.

For more information, visit the project homepage at bigbuild.vic.gov.au/ projects/tarneit-west

Delivered by the Level Crossing Removal Project

levelcrossings.vic.gov.au

1800 105 105 (call anytime) <a>⊙ <a>♠ <











For languages other than English, please call 9209 0147. Please contact us if you would like this information in an accessible format. If you need assistance due to a hearing or speech impairment, visit relayservice.gov.au

