



### West Community Liaison Group

7 November 2018





### Introduction

JIM WILLIAMSON - CHAIR





Time	ltem	Торіс
5:30pm	1	Welcome, introductions and apologies and actions from previous meeting
5:40pm	2	Project Update
6:45pm	3	Tea break
7.00pm	4	Presentation of project videos and photos
7.10pm	5	Member feedback and questions
7.25pm	6	Action summary and close
7.30pm	7	Meeting close



### **WGTA Update**

ANTHONY HAVERS WEST GATE TUNNEL AUTHORITY





### **Caretaker conventions**

- Issued by the Department of Premier and Cabinet
- Started: 6pm on Tuesday, 30 Oct 2018
- End: When the election result is clear
- Guidelines on handling government business during the 2018 State Election period
- Available on Department of Premier and Cabinet's website at <u>www.dpc.vic.gov.au/caretaker</u>



### Cycling, Walking and Pedestrian Update

Charles Fairbairn CPBJH Joint Venture



### More than a road





Reducing conflicts between trucks + local road users

- 14km of new + improved walking + cycling paths
- 2.5km elevated veloway



9 hectares of new open space including parks + wetlands





### New and upgraded paths to make cycling safer





### New and upgraded paths to make cycling safer



- New off-road path between Fogarty Avenue and Hyde Street
- A new bridge over Whitehall Street will create a link between Yarraville Gardens and the Maribyrnong River
- Upgraded cycling facilities along Hyde Street from Somerville Road
- A new bridge over Footscray Road and a new pedestrian and cycling bridge at Dynon Road



### **Construction Update**

Charles Fairbairn CPBJH Joint Venture



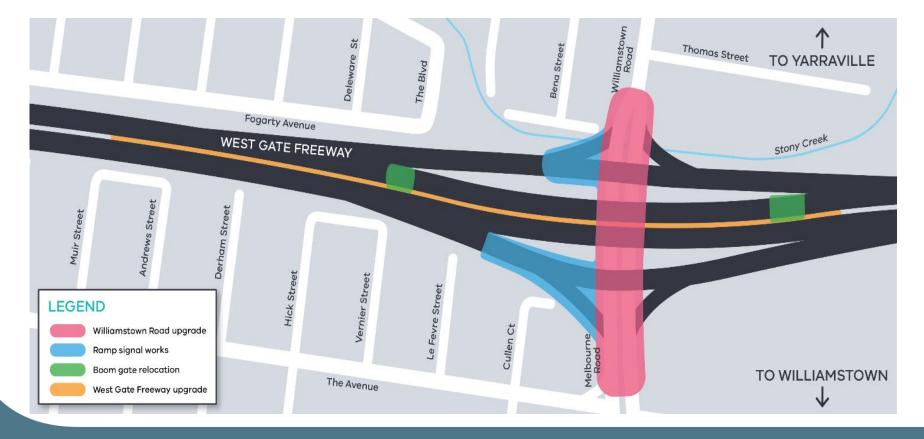
### **Current and upcoming works**

11





### Williamstown Road interchange




WEST GATE TUNNEL

PROJECT

### Williamstown Road interchange continued

#### **November/December**

- Building the permanent inbound exit ramp at Williamstown Road
- Removal of existing noise wall end of Williamstown Road inbound exit ramp
- Widening the inbound bridge (freeway) over Williamstown Road
- Excavation of the shaft for the sewer relocation works across Williamstown Road interchange
- Widening the West Gate Freeway centre median





## Williamtown Road interchange continued



#### **November/December**

### Williamstown Road bridge widening (over freeway)

- Night time closures of the West Gate Freeway to jack up the existing bridge beams and replace the bearings
- Night time closures of Williamstown Road to lift new concrete beams into place
- Concrete pour to join the existing bridge to the newly constructed bridge

#### Traffic switch late November

The inbound carriageway will be switched onto newly constructed lane on the approach to Williamstown Road bridge over the freeway



### **Fogarty Avenue**



### **Fogarty Avenue continued**

#### November – mid 2019

- Temporary noise wall installation
- Temporary noise walls will be installed on Fogarty Avenue between the Hockey Club and Wembley Avenue
- Existing noise walls will be removed once temporary noise walls installed
- Temporary noise walls will remain in place until construction of the new noise walls are complete





### **Fogarty Avenue / The Avenue**

#### **November/December**

#### **Fogarty Avenue**

- 66kV relocation works are ongoing
- Stormwater drainage started in late October (completed in stages) deeper and wider trenches required
- Current stage closure of Fogarty Avenue / The Avenue until end of November

**Newport Rail bridge (The Avenue)** Preparatory works to start in late November including:

- Vegetation removal
- Setting up traffic barriers
- Piling and excavation works



Trenching works on Fogarty Avenue



### South of the West Gate Freeway

**November/December** 

- Piling works for new permanent noise
- walls between Williamstown Road (Melbourne Road) and Newport Rail line
- Piling works for new Muir Street walking and cycling bridge
- Installation of temporary noise wall between Williamstown Road (Melbourne Road) and the Newport Rail line continuing



### **Millers Road interchange**







### **Millers Road interchange continued**

#### **November/December**

#### Widening Millers Road underneath the freeway

- New southbound lane underneath the freeway
- Work switches to building the additional northbound lane later this year

#### **Building temporary and permanent ramps**

- Millers Road temporary inbound and outbound exit ramps
- Millers Road permanent inbound entry ramp

#### Tree removal

Millers Road outbound exit ramp and sections along Beevers Street

#### **Beevers Street**

66kv relocation works still in planning phase

### **Millers Road interchange continued**



#### Walking and cycling bridge – Rosala Avenue / Richards Court

- Setting up site in reserve near Buchanan Road through to Primula Avenue
- Piling works for foundation of walking and cycling bridge
- Rosala Avenue pedestrian overpass will remain open during these works

#### Installation of temporary noise walls

- Adjacent to residential fences from the reserve near Buchanan Road through to Millers Road
- Millers Road outbound exit ramp and sections along Beevers Street

#### Paringa Road works began in late September

- Long-term closure of Paringa Road from Millers Road
- Gas and telecommunication relocations underway



### West Gate Freeway - Chambers Road to Grieve Parade





### West Gate Freeway - Chambers Road to Grieve Parade



#### **November/December**

- Local road closures
- Widening works in this area require some temporary road closures to be put in place between:
  - Freemans Road;
  - Misten Avenue;
  - Rosala Avenue; and
  - Irwin Avenue.


Access to all properties will be maintained although some properties will experience changes to the way they access their property.

#### • Temporary and new noise walls

- Installing a temporary noise wall between Freemans Road and Chambers Road
- Removing the existing noise wall following the installation of the temporary noise wall
- Foundations for the new permanent noise wall with piling starting early next year

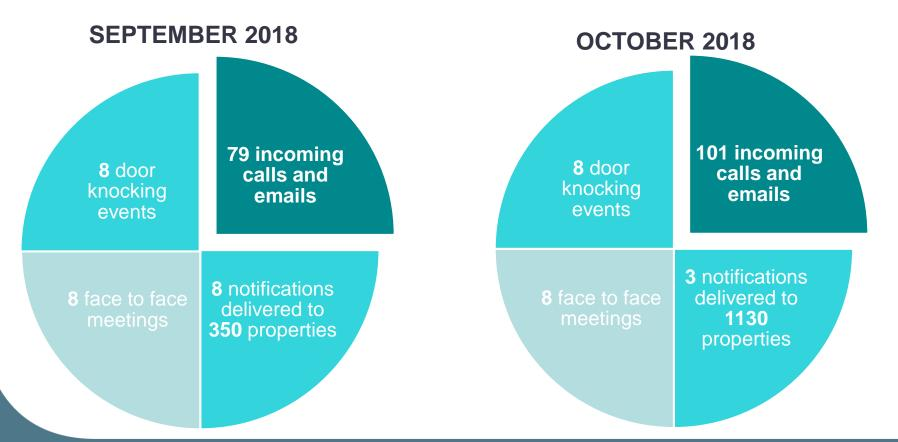
### **Postponed works**

- 220kv power line works, monopole installation and Muir Street pedestrian overpass
- Temporary closure of the pedestrian overpass connecting Muir Street and Fogarty Avenue has been postponed
- Enabling the safe relocation of high voltage power lines
- Working with AusNet on determining the best time to complete these works.



### **Keeping communities informed**





### Who are we hearing from?

## Millers Road 11% of enquires

## Fogarty Avenue 11% of enquires



Beevers Street 7% of enquires Other queries relate to property condition surveys and traffic updates

Williamstown Road 8% of enquires

### **Employment and learning opportunities**



Group	Commitment	Outcome to 31 October 2018	Comment
Women	400 – 600	525	230 CPBJH JV 181 AJJV 114 subcontractors
Retrenched automotive workers	100 – 150	10	Significant opportunity in construction ro yet to commence
People seeking asylum and new migrants (less than 52 weeks)	35 – 50	142	The achievement is 300% of the stretch target
People who identify as Aboriginal or Torres Strait Islander	80 -90	40	
People living with disability	30 - 40	13	
Students in juvenile detention (SWPL)	10 – 15		Yet to commence
Students from disadvantaged backgrounds (SWPL)	20 - 25		Yet to commence





# Presentation of project videos and photos

DAVID CLEMENTS TRANSURBAN





### **West Gate Freeway**



**10+ km** of traffic safety barriers

New inbound exit ramp

Relocating Utilities Extensive works to remove 25 gantries + 78 light poles



### **West Gate Freeway**





West Gate Freeway

Widening works underway

### **West Gate Freeway**





#### Tunnels

**Getting ready to ship** first TBM



### **THANK YOU**

