

WORKS COMPLETE AT AVIATION ROAD

A train crosses over the new pedestrian and cyclist underpass at Aircraft Station.

AVIATION ROAD LAVERTON SEPTEMBER 2022

New pedestrian and cyclist underpass and car parks at Aircraft Station now open

The new pedestrian and cyclist underpass and car parks are open at Aircraft Station. Newly landscaped open spaces are also available for the community to enjoy in the station precinct.

The new underpass connects Aircraft Station to Maher Road and Aviation Road. The eight-metre-wide, well-lit and open underpass can be accessed by stairs and ramps on both sides of the rail line.

The station precinct also has two new landscaped forecourts and 100 new and upgraded car parks as part of the Car Parks for Commuters program.

Completion of these works follows removal of the level crossing, with a new road bridge built over the rail line, reducing congestion for thousands of motorists every day.



Scan the QR code for a video of the new Aircraft Station precinct

Why this level crossing had to go



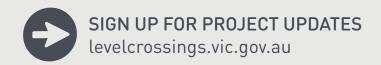
7000 vehicles travel along Aviation Road every day



Boom gates were down for 35% of the morning peak



Seven near misses at the level crossing between 2004 and 2014











New 25-metre-long pedestrian and cyclist underpass

100 new and upgraded

Two new landscaped

More than 350 new

car spaces

forecourts

trees planted



New 26 space secure bike parkiteer



37 new bike hoops



New shared use path on Maher Road

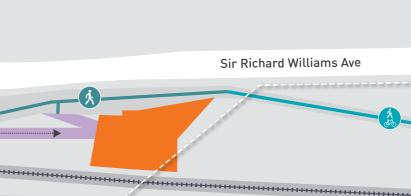








The new pedestrian and cyclist underpass connects Maher Road and Aviation Road to Aircraft Station



Seating in the new landscaped forecourts



Maher Rd bridge



Railway Ave

Ramps and stairs in the new landscaped forecourts connect pedestrians and cyclists to the station platforms



New and upgraded bike storage facilities



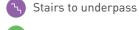
Northern forecourt

Aviation Rd





- Car park access





← Accessible ramps to station





Accessible ramps to platforms



THANK YOU, LAVERTON!

We'd like to thank the community for your patience during these works.

More level crossings to go in the west

Along with Aviation Road in Laverton, Old Geelong Road in Hoppers Crossing and Ferguson Street in Williamstown are among the most recently completed level crossing removal projects in Melbourne's west.

Melbourne's 65th level crossing has been removed at Fitzgerald Road in Ardeer, and the nearby Robinsons Road level crossing will follow in September, months ahead of schedule.

Major works have now begun at Mt Derrimut Road in Deer Park, where we are removing the level crossing by raising the rail line over the road. We'll also build a new Deer Park Station.



New landscaped forecourt leading to the pedestrian and cyclist underpass

Project timeline

Rail passengers enjoy a coffee at our April community event.



2019

- Start of major works
- Level crossing removed



2020

• Landscaping works



2021

 Underpass construction and car park upgrade started



2022

- Underpass and car park open
- Landscaping and finishing works
- Major works complete mid 2022

CONTACT US

contact@levelcrossings.vic.gov.au 1800 105 105

Level Crossing Removal Project GPO Box 2392, Melbourne VIC 3001



Translation service – For languages other than English, please call 9209 0147.

Please contact us if you would like this information in an accessible format.

If you need assistance because of a hearing or speech impairment, please visit relayservice.gov.au